


AIR, WATER, NOISE AND METEOROLOGICAL MONITORING – MARCH 2021 PINE DALE MINE, BLACKMANS FLAT Prepared for Pine Dale Mine Community Consultative Committee Prepared by RCA Australia

RCA ref 6880-1850/1





RCA AUSTRALIA

ABN 53 063 515 711

92 Hill Street, CARRINGTON NSW 2294

Telephone: +61 2 4902 9200 Facsimile: +61 2 4902 9299 Email: <u>administrator@rca.com.au</u> Internet: www.rca.com.au

This document is and shall remain the property of RCA Australia. The document may only be used for the purpose for which it was commissioned and in accordance with the Terms of Engagement. Unauthorised use of this document in any form whatsoever is prohibited.

	DOCUMENT STATUS						
Rev No	Comment	Author	Reviewer	Approved for Issue (Project Manager)			
				Name	Signature	Date	
/0	Final	K Nealon	K Davies	K Nealon	knode	16.04.21	
/1	Final (amended drawings)	K Nealon	K Davies	K Nealon	penade	20.04.21	

DOCUMENT DISTRIBUTION					
Rev No	Copies	Format	Issued to		
/0	1	Electronic (email)	Pine Dale Mine – Graham Goodwin graham.goodwin@energyaustralia.com.au	16.04.21	
/0	1	Electronic (email)	Energy Australia- Mark Frewin mark.frewin@energyaustralia.com.au	16.04.21	
/0	1	Electronic report	RCA – job archive	16.04.21	
/1	1	Electronic (email)	Pine Dale Mine – Graham Goodwin graham.goodwin@energyaustralia.com.au	20.04.21	
/1	1	Electronic (email)	Energy Australia- Mark Frewin mark.frewin@energyaustralia.com.au	20.04.21	
/1	1	Electronic report	RCA – job archive		





Contents

1	INTRO	DUCTION	1
2		YTICAL PROCEDURES	1
3	WATE	R MONITORING RESULTS	3
	3.1 3.2	GROUNDWATER SURFACE WATER MONITORING	
4		UALITY RESULTS	4
	4.1 4.2	High Volume Air Samplers (HVAS)Depositional Dust Monitoring4.2.1Allowable Depositional Dust Limits	4
5	METE	OROLOGICAL MONITORING	4
6	BLAS	FING RESULTS	5
7	NOISE	MONITORING RESULTS	5
8	OPER	ATIONAL ACTIVITIES	5
9	SUMM	ARY	5
10	LIMIT	ATIONS	6

APPENDIX A

MONITORING LOCATIONS

APPENDIX B

DEPOSITIONAL DUST GRAPHS

APPENDIX C

METEOROLOGICAL DATA

RCA ref 6880-1850/1

20 April 2021

Enhance Place Pty Ltd PO Box 202 WALLERWANG NSW 2845

Attention: Mr Graham Goodwin



Geotechnical Engineering Engineering Geology Environmental Engineering Hydrogeology Construction Materials Testing Environmental Monitoring Sound & Vibration

Occupational Hygiene

REPORT COMPILED FOR COMMUNITY CONSULTATIVE COMMITTEE DETAILING AIR, WATER AND METEOROLOGICAL MONITORING AT PINE DALE MARCH 2021

1 INTRODUCTION

This report presents the results of air, water, noise and meteorological monitoring undertaken at Pine Dale Mine, Blackmans Flat during the month of March 2021.

Air and water samples were collected by RCA Laboratories – Environmental staff. Meteorological data was obtained from the site weather station.

This report satisfies the requirements to monitor environmental parameters as presented in the Pine Dale Mine Environmental Protection Licence (EPL 4911).

2 ANALYTICAL PROCEDURES

The analytical procedures used by RCA Laboratories – Environmental (NATA Accreditation number 9811) are based on established internationally recognised procedures such as APHA and Australian Standards. Analytical test methods are detailed in **Table 1**.

Analysis	Method	Units	Analysing Laboratory	NATA Accreditation Status
Determination of Suspended Particulate Matter	ENV-LAB003	µg/m³	RCA Laboratories – Environmental	NATA Analysis
Determination of Particulate Matter – Deposited Matter	ENV-LAB004	g/m² per month	RCA Laboratories – Environmental	NATA Analysis
рН	ENV-LAB006	рН	RCA Laboratories – Environmental	NATA Analysis
Conductivity	ENV-LAB010	µS/cm	RCA Laboratories – Environmental	NATA Analysis
Total Suspended Solids	ENV-LAB009	mg/L	RCA Laboratories – Environmental	NATA Analysis
Turbidity	ENV-LAB037	NTU	RCA Laboratories - Environmental	NATA Analysis
Oil and Grease	ENV-LAB022	mg/L	RCA Laboratories - Environmental	Non-NATA Analysis
Major Anions (Alkalinity, Cl, SO₄)	ED037, ED041, ED045	mg/L	ALS	NATA Analysis
Major Cations (Ca, Mg, Na, K)	ED093	mg/L	ALS	NATA Analysis
Dissolved Metals	EG020F	mg/L	ALS	NATA Analysis

Table 1 Analytical Test Methods

ALS Environmental has been used to obtain analysis of anions, cations and dissolved metals (NATA Accreditation number 825).



3 WATER MONITORING RESULTS

3.1 GROUNDWATER

A total of two (2) groundwater samples were collected from within the Pine Dale Mine site during March 2021. Water quality analysis results are shown in **Table 2**. Groundwater monitoring locations are shown in **Appendix A**.

Table 2Groundwater Analysis Results

ANALYSIS	UNITS	P6	P7			
Sample Number	-	03216880009	03216880010			
Date Sampled	-	09/03/21	09/03/21			
Time Sampled	-	7:29	10:08			
Depth to Water from Surface	m	22.75	5.54			
Water Level (AHD)	m	894.20	888.86			
Temperature	°C	14.6	17.4			
рН	pН	5.99	<u>6.19</u>			
Conductivity	µS/cm	1590	791			
Turbidity	NTU	19				
Dissolved Oxygen	mg/L	6.2				
Total Suspended Solids	mg/L	32				
Oil and Grease	mg/L	<5				
Bicarbonate Alkalinity (CaCO ₃)	mg/L	68				
Total Alkalinity (CaCO ₃)	mg/L	68				
Sulphate (as SO ₄)	mg/L	621				
Chloride	mg/L	54				
Calcium	mg/L	166				
Magnesium	mg/L	70				
Sodium	mg/L	80				
Potassium	mg/L	22				
Cobalt (dissolved)	mg/L	0.049				
Manganese (dissolved)	mg/L	2.8				
Nickel (dissolved)	mg/L	0.1				
Zinc (dissolved)	mg/L	0.034				
Iron (dissolved)	mg/L	35.9				
Trigger Values						
pH trigger level ^a	pН	6.2 - 8.0	6.3 - 8.0			
Conductivity trigger level	µS/cm	1180	852			
Water Level (AHD) [♭]	m	887.90	883.28			
Revised Trigger Values ^c						
pH trigger level ^d	рН	5.6	6.3			
Water Level (AHD) ^b	М	887.9				

Indicates analysis was not required.

^a pH trigger value is exceeded if the pH is outside the nominated range.

^b Water Level trigger is exceeded if the AHD water level drops below the nominated trigger level.

^c Proposed trigger values to be used alongside the currently approved trigger values.

^d pH trigger value is exceeded if pH is below the nominated value.

Results shown in **bold** indicates exceedance of trigger value.

Results shown in <u>underline</u> indicates exceedance of revised trigger value.



3.2 SURFACE WATER MONITORING

Quarterly surface water monitoring was not required to be undertaken during March 2021.

4 AIR QUALITY RESULTS

4.1 HIGH VOLUME AIR SAMPLERS (HVAS)

Monitoring for TSP and PM_{10} using HVAS was removed from Environment Protection Licence 4911 in November 2020. The Pine Dale Mine Air Quality and Greenhouse Gas Management Plan (AQGGMP) was reviewed and updated to reflect this change. The updated AQGGMP was submitted to the Department of Planning, Industry and Environment (DPIE) for endorsement. The AQGGMP was endorsed by DPIE on 4 December 2020 and was subsequently uploaded onto the Pine Dale Mine website.

4.2 DEPOSITIONAL DUST MONITORING

The depositional dust monitoring exposure period for March 2021 was 4 February 2021 – 8 March 2021. Depositional dust gauges at this facility conform to AS/NZS 3580.10.1:2016 and AS/NZS 3580.1.1:2016. The March exposure period was 32 days which is within the 30 ± 2 days dust exposure period stipulated in AS/NZS 3508.10.1:2016. Depositional dust monitoring results are shown in **Table 3**. Depositional dust monitoring locations are shown in **Appendix A**.

Deposit Gauge	Number of Days	Notes	Insoluble Solids	Ash	Combustible Matter
D1	32	IT	1.2	0.7	0.5
D3	32	I	0.6	0.4	0.2
D4	32	I	0.2	<0.1	0.2
D5	32	I	0.1	0.1	<0.1
D6	32	I	0.2	0.1	0.1

Table 3Depositional Dust Monitoring

All units are g/m²/month

I – Insects (eg, Ants, Spiders)

T – Tree litter (leaves, gumnuts)

4.2.1 ALLOWABLE DEPOSITIONAL DUST LIMITS

The EPA long term (annual average) deposited dust limit is 4g/m² per month. The rolling annual average depositional dust results for all sites within the period (April 2020 – March 2021) are in compliance with consent conditions. The annual average for dust gauges D1, D3, D4, D5 and D6 are all less than or equal to 1.0g/m² per month. Annual averages are shown in the depositional dust gauge graphs provided in **Appendix B**.

5 METEOROLOGICAL MONITORING

Pine Dale Mine records meteorological data continuously via an onsite weather station. Details of the weather data recorded during the period 1 to 31 March 2021 are shown in **Appendix C**.



Data availability during this period was 100%.

6 BLASTING RESULTS

No blasting was undertaken during this month as mining operations have ceased since the end of March 2014.

7 NOISE MONITORING RESULTS

Quarterly noise monitoring was undertaken at Pine Dale on the 25th and 26th March 2021. Results are contained within the Pine Dale Mine Environmental Noise Survey Report (RCA Report 13856-411/0). There was no measured noise contribution from Pine Dale Mine identified during the noise survey.

8 OPERATIONAL ACTIVITIES

All of the approved minable reserves at the Pine Dale Mine have now been exhausted. Operational mining and the last coal sales ceased as of the end of March 2014.

Pine Dale Mine has been placed in care and maintenance since April 2014. All former operators have been made redundant; however, some statutory positions still remain.

9 SUMMARY

During the month of March 2021 environmental monitoring results were found to be generally in compliance with stipulated criteria with the exception of:

- The electrical conductivity at groundwater bore P6 was greater than site-specific trigger value.
- pH at groundwater bores P6 and P7 were below the lower site-specific trigger value.

The revised trigger values do not have a limit for electrical conductivity, as such P6 would be compliant. The pH at P6 was above the revised trigger value and is therefore also compliant. The pH at P7 remained below the revised trigger value and is non compliant.

All depositional dust gauge results are well below the EPA Long Term (annual average) criteria of 4g/m².month based upon a rolling average of the past 12 months.

Meteorological monitoring was undertaken for the entire month of March with 100% data capture.

Quarterly noise monitoring was undertaken during March 2021, noise monitoring survey results shows no noise contribution from Pine Dale Mine.

Pine Dale Mine ceased operation in March 2014 and therefore no blasting occurred at the site.



10 LIMITATIONS

This report has been prepared for Enhance Place Pty Ltd in accordance with an agreement with RCA Australia (RCA). The services performed by RCA have been conducted in a manner consistent with that generally exercised by members of its profession and consulting practice.

This report has been prepared for the sole use of Enhance Place. The report may not contain sufficient information for purposes of other uses or for parties other than Enhance Place. This report shall only be presented in full and may not be used to support objectives other than those stated in the report without written permission from RCA Australia.

The information in this report is considered accurate at the date of issue with regard to the current conditions of the site. Conditions can vary across any site that cannot be explicitly defined by investigation.

Environmental conditions including contaminant concentrations can change in a limited period of time. This should be considered if the report is used following a significant period of time after the date of issue.

Yours faithfully

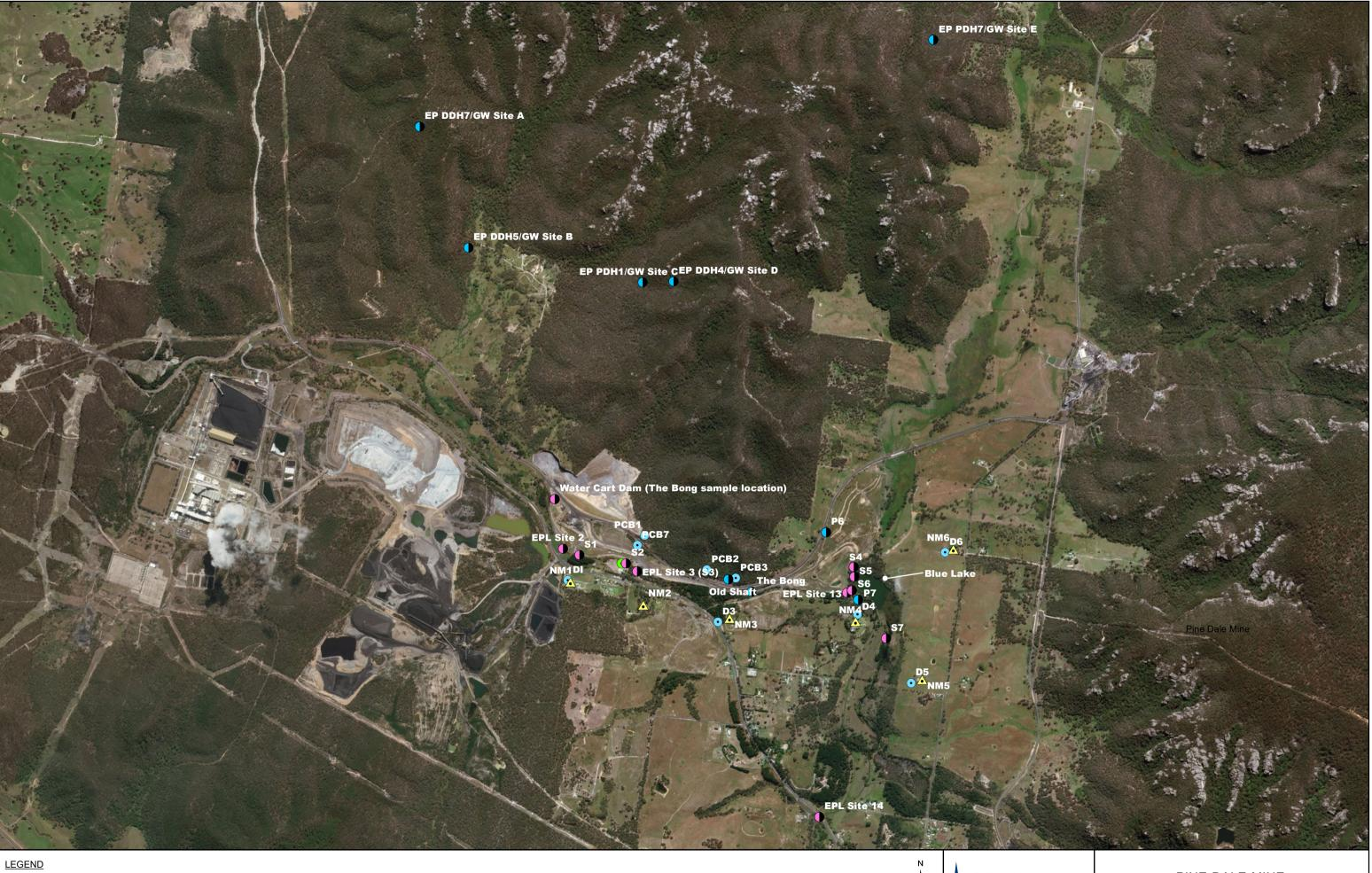
RCA AUSTRALIA

Kirsty Nealon Senior Environmental Scientist



Appendix A

Monitoring Locations



700

metres

0 175 350

1,050

1,400

 \bullet

Noise Monitoring Location

Depositional Dust Monitoring Location

Groundwater Monitoring Location

High Volume Air Sampling Location

Metorological Monitoring Location

Surface Water Monitoring Location

•

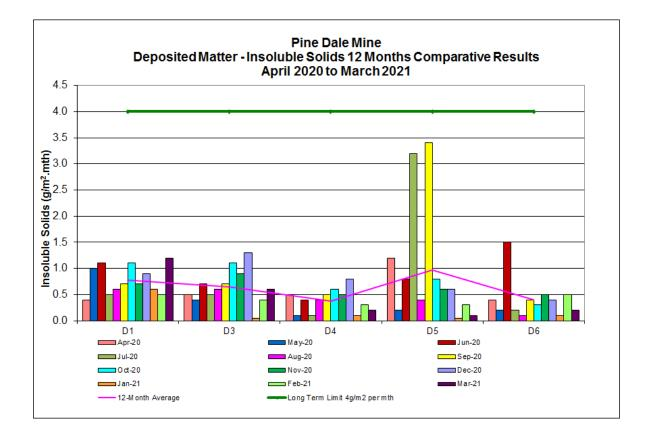
 \bullet



PINE DALE MINE ENVIRONMENTAL MONITORING LOCATION PLAN

Appendix B

Depositional Dust Graphs



Appendix C

Meteorological Data

